



MINUTES Rockingham Planning Commission Metropolitan Planning Organization July 10, 2019

Hampstead Town Office, Hampstead NH

Commissioners/MPO Reps Present: B. Kravitz, Chairman (Hampton); M. Turell (Atkinson); S. Hastings, A. Davis (Hampstead); P. Wilson (North Hampton); L. Cushman (Stratham); M. McAndrew (New Castle); J. Doggett (Newton); R. Nichols (C&J); G. Coppelman, P. Coffin (Kingston);

Guests: L. Wilson (North Hampton); S. Kravitz (Hampton)

Staff: T. Roache (Executive Director); D.Walker (Assistant Director); S. Bogle (Sr. Transportation Planner); A. Pettengill (Business Manager)

1. Call to Order: Kravitz convened the MPO meeting at 7:10 p.m.

2. MPO Minutes April 10, 2019

Nichols noted that he represented C&J and not COAST as erroneously listed in the attendance. Coppelman moved to approve Minutes of April 10, 2019 with correction; Doggett seconded. **SO VOTED**. (2 abstentions)

3. Public Hearing - Amendment #1 2019 Transportation Improvement Program - D. Walker

Kravitz opened the Public Hearing at 7:15 p.m.

Walker reviewed Amendment #1 and the four statewide programs and one statewide project that were amended. He also reviewed how to read the TIP Revision Report. He noted there is no reason to worry about Air Quality Conformity since the MPO has been in attainment since 2013 and will rely on the previous analyses. He also noted that Fiscal Constraint is maintained. The Technical Advisory Committee (TAC) has reviewed the amendments and recommended approval by the Policy Committee. Coppelman moved to approve the TIP Amendment #1; Doggett seconded. SO VOTED.

Kravitz closed the Public Hearing at 7:20 p.m.

4. Congestion Management Process (CMP) Update - D. Walker

Walker explained that June 14th was the deadline for submittal of letters of interest for the 2019 funding round for federal Congestion Mitigation/Air Quality (CMAQ) program administered by NH Dept of Transportation. This is a regional approach to manage congestion through planning

and environmental review processes. He referred to a list of Letters of Interest as part of Attachment 3. Twelve letters of interest were received from four MPO towns and five other agency projects. RPC and DOT staff will work together on analysis of each project's air quality benefits. Walker noted that the RPC is updating the CMP at this time because FHWA put us in Corrective Action since our CMP is 10 years old. He stated that we now have purchased some travel time data to address the federally required performance measures. Discussion followed.

5. Project Updates

- a. <u>Congestion Mitigation & Air Quality Program (CMAQ) Update</u>: Bogle explained that CMAQ is a federally funded program where 80% of the funds are used to reduce traffic congestion and improve air quality. The next round has begun and the MPO received 12 letters of interest. There will be project selection criteria established for reviewing the projects. Full applications are due to NHDOT by September 6th and the RPC's ranking of the projects is due November 1st.
- b. 2021-2030 Ten Year Plan Update: Walker noted that NHDOT held the hearing and presented the Plan which includes a focus on pavement preservation and reduction of red list bridges; completing I93 and Exit 4A. He also noted that July 31st is the first GACIT meeting in Kingston at the Library at 2 p.m.; August 14th is the first hearing for the Draft 10 Year Plan. Discussion followed regarding the lack of multi-modal transit in the region and how to get that in the TIP and prioritize transit projects in general. Walker also stated that the Corridor Study Program plan is coming soon. This is a document that looks at priorities for FY 21 in transportation corridors around the region.
- c. <u>Bicycle Level of Traffic Stress Input</u>: Bogle explained that the RPC applied for and received \$100k in grant funds to incorporate Bike Traffic Stress (4 basic stress levels riders experience in the region) into MPO Performance Based Planning in an effort to get more robust multimodal projects into the Long Range Plan. The project involves data collection and refining of a model to gain a performance measure which can then be used in project identification and prioritization. Timeline is as follows: network analysis-July; package results-August; performance measures implementation -Aug & Sep; report development -Aug & Sep; peer sharing-Oct & Nov. The public will be asked to look at maps and input their experience on stressful biking areas or locations.

6. Public Comment - None

7. Kravitz thanked Alan Davis for his hospitality and the Town of Hampstead for hosting. Meeting adjourned at 8:15 p.m.

Respectfully submitted
Annette Pettengill, Recording Secretary





156 Water Street | Exeter, NH 03833 603-778-0885 | www.theRPC.org

Memorandum

DATE: October 4, 2019

TO: MPO Policy Committee

FROM: David Walker

RE: Draft Ten Year Plan

The draft 2021-2030 State Ten Year Plan was released by NHDOT on August 12, 2019 and includes the six priority projects recommended by the MPO (as well as a few other new entries) as well as the projects that were already part of the document that have yet to be completed. The attached table provides a summary overview of the 46 included projects within the MPO region with all new projects highlighted with ** on the left side of the table. The right side of the table includes the page number on which each project appears in the 8/12/19 version of the Draft Ten Year Plan. Debt Service and Transit Agency projects are included separately at the end as they cover the entire Ten Year Plan (mostly).

There are a handful of projects that do not appear in the draft as they have been completed or are anticipated to be advertised/completed prior to the start of FY 2021. This includes the following projects:

- Hampton-Portsmouth 26485 Hampton Branch Rail Corridor Purchase and trail construction
- Hampton Falls 29610 US 1/NH 88/NH 84 Traffic Flow Improvements Study
- North Hampton 24457 US 1 Bridge over B&M Railroad
- Portsmouth 27690 US 1 Bypass Hodgson Brook Culvert Rehabilitation
- Portsmouth 13455D Replacement of Woodbury Ave and Start Street Bridges over the US 1
 Bypass
- Salem 41750 Salem Bike-Ped Corridor extension
- Salem to Manchester 14633J Construct 4th lane northbound and southbound on I-95

Councilor Prescott has held two hearings already with good turnout in Hampton on September 23 and Salem on October 1. There are two remaining Ten Year Plan Hearings scheduled for the RPC region where the public will have the opportunity to hear NHDOTs presentation on the process and funding constraints, the MPO project selection process and priorities, as well as provide feedback on the draft plan. These hearings for Executive Council District 3 will occur on October 8 at the Portsmouth Public Library, and October 28 at the Kingston Library and both hearings will begin at 6:00 PM. In addition, in an effort to expand opportunities for public involvement, NHDOT has developed an online survey asking for input on larger strategic approaches to the Ten Year Plan and project types in New Hampshire. The survey can be found on the NHDOT website (www.nh.gov/dot) and takes about 10 minutes to complete.

RPC Region Projects in the Draft 2021-2030 Ten Year Plan

	City Town	Doods	Canno		50111			Previous	Current		Future	nflatad Cast	_
	CityTown	Roads	Scope	PE	ROW	CON		Funding	 Funding	-	Funding	nflated Cost	
29608	Epping	NH 125	NH Rte 125 Improvements from NH 101 to NH 87 - 2.6 miles	2021	2022	2025	·	1,226,830	\$ 13,057,474	\$	-	\$ 14,284,304	56
40623	Exeter	NH 111A	Bridge Replacement to address Red List Bridge carrying NH 111A over Little River (Br No 075/078)	2022	2024	2026	\$	-	\$ 3,501,310	\$	-	\$ 3,501,310	56
40436	Exeter	NH Route 111 (Kingston Road)	Widen shoulders to 5' on Kingston Road (NH Route 111) for approximately 1.1 miles. (14-26TAP)			2023	\$	158,449	\$ 1,025,102	\$	-	\$ 1,183,551	57
41717	Hampstead	NH121/Derry Rd/Depot Rd	Improve the intersection of NH121/Derry Rd/Depot Rd	2023	2026	2028	\$	-	\$ 2,569,935	\$	-	\$ 2,569,935	64
40797	Hampton	Ocean Boulevard	Improvements to Ocean Boulevard.	2021	2021	2024	\$	687,500	\$ 7,375,334	\$	-	\$ 8,062,834	64
* 41584	Hampton	NH 101/ US 1	NH 101/ US 1 Interchange Reconfiguration	2028	2028	2028	\$	-	\$ 7,408,518	\$	-	\$ 7,408,518	65
* 42573	Hampton	US 1	Address Red List bridge (163/184) carrying US 1 over PAR (ABD) in the Town of Hampton	2021	2026	2028	\$	-	\$ 7,711,913	\$	-	\$ 7,711,913	65
* 42606	Hampton	Winnacunnet Road	Complete Streets Improvements	2025	2027	2029	\$	-	\$ 1,181,661	\$	-	\$ 1,181,661	66
42115	Hampton-North Hampton- Portsmouth	I-95	Hi-Mast Light Replacement with LED Lighting at Exits 2, 3, and 4 Interchanges of I-95	2022		2022	\$	894	\$ 836,973	\$	-	\$ 837,973	67
* 42610	Kensington	NH 107/NH150	Intersection realignment and upgrades	2025	2028	2030	\$	-	\$ 2,469,461	\$	-	\$ 2,469,461	79
42517	New Castle	NH 1B	Construct Bicycle Shoulders and SW along Wentworth Rd, NH 1B from Beach Hill Rd. to Neals Pit Ln	2021	2021	2024	\$	36,000	\$ 406,489	\$	-	\$ 442,489	117
16127	New Castle-Rye	NH 1B	Bridge replace, Single Leaf Bascule Bridge, NH 1B over Little Harbor (Red List) Br No 066/071			2021	\$	5,202,505	\$ 7,124,040	\$	-	\$ 12,326,545	117
41713	New Castle-Rye	NH 1A & 1B	Bicycle and pedestrain safety accommodationson NH 1A & 1B.	2023	2025	2028	\$	-	\$ 2,926,922	\$	-	\$ 2,926,922	118
28393	Newfields- Newmarket	NH 108	Bridge Rehabilitations, address bridges carrying NH 108 over BMRR Bridge numbers 127/081 & 125/054	2021		2022	\$	561,000	\$ 5,868,852	\$	-	\$ 6,429,852	119
11238Q	Newington-Dover	NH 16 / US 4 / SPLDG TPK	Reconstruct Spaulding Tpk from LBB to Dover Toll Booth & Exit 6 interchange (incl. new soundwalls)			2021	\$	61,074,359	\$ 9,569,359	\$	-	\$ 70,643,719	119
112385	Newington-Dover	SPLDG TPK / Little Bay Bridges	Remove the superstructure General Sullivan Br & provide the most cost effective bike/ped connection	2022	2023	2024	\$	-	\$ 29,935,353	\$	-	\$ 29,935,353	120
11238U	Newington	NH 16 / US 4 / SPLDG TPK	Highway and Bridge Maintenance Facility Construction between Exit 3 and 4 along NH16			2021	\$	3,866,324	\$ 3,258,760	\$	-	\$ 7,125,084	120
11238V	Newington	NH 16 / US 4 / SPLDG TPK	Environmental Remediation at the former Newington Country Store Site	2021			\$	102,963	\$ 31,712	\$	-	\$ 134,674	121
41436	Newton	Pond Street	Address the Red List bridge carrying Pond Street over PAR in the Town of Newton (064/107)	2023		2026	\$	-	\$ 1,622,108	\$	-	\$ 1,622,108	122
29617	Newton	NH 108	Improvements to Rowe's Corner (Maple Ave, Amesbury Rd)		2021	2022	\$	330,000	\$ 973,418	\$	-	\$ 1,303,418	122
24457	North Hampton	US 1	Superstructure replacement of bridge carrying US 1 over Boston & Maine RR (Red List Br No 148/132)			2021	\$	1,347,500	\$ 5,088,600	\$	-	\$ 6,436,100	123

<u>_</u>	Project #	CityTown	Roads	Scope	PE	ROW	CON		Previous Funding		Current Funding		Future Funding	ı	nflated Cost	Page
ſ	L0044E	Plaistow-Kingston	NH 125	Reconstruct NH 125: anticipated 3 lanes, from south of	2021	2021	2023	\$	3,734,500	\$	13,466,458	\$	-	\$	17,200,958	131
-		-1		town line northerly approx 1.8 mi										_		
4	10645	Plaistow	NH 125	Signal coordination and control along corridor from	2023	2025	2026	Ş	-	\$	1,339,141	\$	-	\$	1,339,141	132
-	10011	District of	NIII 424 A / NA:	Mass S/L to Old County Road	2024	2022	2025		440.000	_	4 4 2 7 6 2 4	4		_	4 227 624	400
ľ	10641	Plaistow	NH 121A / Main	Traffic Calming and Safety Improvements	2021	2023	2025	\$	110,000	۶	1,127,681	\$	-	\$	1,237,681	132
-	15724	Portsmouth, NH-	Street U.S. 1. Dymass	Bridge Replacement, US 1 Bypass over Piscataqua River		2021		٠ ,	216,170,446	۲.	5,733,156	۲.		۲	221,903,602	133
	15731	· ·	US I Bypass			2021		۶.	216,170,446	\$	5,/33,156	Ş	-	>	221,903,602	133
-	1.00	Kittery, ME Portsmouth, NH-	LOE	(Sarah Mildred Long Bridge) (Red List) Preservation of Bridge over Piscataqua River (High Level			2021	Ċ	42,724,687	ć	11 014 157	ć		Ċ	53,738,844	124
ŀ	L6189	•	1-95				2021	Þ	42,724,687	\$	11,014,157	Ş	-	>	53,/38,844	134
	L6189B	Kittery, ME Portsmouth, NH-	1.05	Bridge) ITS Improvements to I-95 from Portsmouth, NH to York,			2021	ċ	1,267,143	Ļ	4,651,389	\$		\$	5,918,532	134
		York, ME		ME									-			
	29640	Portsmouth	US 1	US Rte 1 Improvements (1.7 mi.) from Constitution Dr	2022	2022	2025	\$	1,265,000	\$	10,337,654	\$	-	\$	11,602,654	135
				to Wilson Rd & from Ocean Rd to White Cedar Dr												
4	10644	Portsmouth	Market Street - RR	Railroad crossing upgrade on Market Street	2023	2025	2026	\$	-	\$	887,436	\$	-	\$	887,436	136
7	10642	Portsmouth	Maplewood	Complete Streets improvements on Maplewood	2021	2023	2025	\$	50,000	\$	692,904	\$	-	\$	742,904	136
			Avenue	Avenue from Congress Street to Vaughan Street				ļ [*]	,	ļ [*]	,			·	,	
**	12611	Portsmouth	Grafton Drive	Intersection Improvements on Grafton Drive by	2026	2028	2029	\$	-	\$	1,394,639	\$	-	\$	1,394,639	137
				Portsmouth Transportation Center and Pease Golf												
				Course				İ								
**	12608	Portsmouth	Market St/Russell	Intersection Improvements	2026	2028	2029	\$	-	\$	1,394,639	\$	-	\$	1,394,639	137
			St					į								
**	12612	Portsmouth	International Drive	Signalization of International Drive/ Manchester	2027		2030	\$	-	\$	387,555	\$	-	\$	387,555	138
				Square/ Corporate Drive Intersection				<u> </u>								
	L0418X	Salem-	I-93	Final Design (PE) and ROW for I-93 Salem to	2021			\$	8,766,955	\$	163,966	\$	-	\$	8,930,921	142
		Manchester		Manchester Corridor post September 4, 2014				<u> </u>								
	L2334	Salem	NH 28	Reconstruct Depot Intersection NH 28 Broadway and			2021	\$	10,691,530	\$	1,542,000	\$	-	\$	12,233,530	147
				NH 97 Main Street add turn lanes on NH 28 MUPCA												
-	11412	Sandown	Phillips Road	Bridge Replacement - Phillips Road over Exeter River -	2027	2027	2027	\$	-	\$	700,317	\$	-	\$	700,317	148
				BR. #093/109												
4	1712	Seabrook	US-1	Capacity Improvements on US 1 between New Zealand		2021	2023	\$	300,000	\$	2,668,081	\$	-	\$	2,968,081	149
				Road and the Hampton Falls Town Line.												
**	12609	Seabrook	Seabrook Branch	Multi-use Path on Former B&M Railroad Tracks	2027		2030	\$	-	\$	1,386,773	\$	-	\$	1,386,773	150
			Rail Corridor		į			<u> </u>		<u> </u>						
	L5904	Seabrook-	NH 1A	Reconstruction of the Red List bridge carrying NH 1A	2021	2021	2023	\$	3,148,028	\$	40,536,207	\$	-	\$	43,684,235	149
		Hampton		over Hampton River (Br No 235/025)												
4	1711	Stratham	NH108/Bunker Hill	Signalization, Turn Lanes and Intersection Realignment	2023	2025	2028	\$	-	\$	1,283,059	\$	-	\$	1,283,059	161
			Avenue	at the NH108/ Bunker Hill Intersection.	İ			į								
L								<u> </u>								
				Total					262 022 612						E77 A72 22E	

Total \$ 362,822,613 \$ 214,650,506 \$ - \$ 577,473,225

Project	# CityTown	Roads	Scope	PE ROW	CON	Previous Funding		Current Funding		nflated Cost	Page
** 14800A	Salem to	I-93	Mainline, Exit 1-STA 1130 & NH38 (Salem), Bridges	2021-2025		\$ 16,044,630	\$	33,727,395	\$ -	\$ 49,772,025	144
	Manchester		073/063 & 077/063 Both Red List-Debt Service								
42710	Seabrook-	NH 1A	Debt Service Project for Seabrook-Hampton 15904	2023-2030-	+	\$ -	\$	11,604,036	\$ 7,199,354	\$ 18,803,390	150
	Hampton				į		į				
CART	CART	CART	CART Operating, ADA, Capital Preventive Maintenance,	2021-2030			\$	6,621,433		\$ 6,621,433	189
5307			Planning, FTA 5307 Funds		İ						
CART	CART	CART	CART funding for Seniors and Individuals with	2021-2030			\$	1,650,278		\$ 1,650,278	189
5310			Disabilities. Annual FTA Section 5310 Apportionmennt		į		ļ				
CART	CART	CART	CART funding for Capital Vehicles and Equipment.	2021-2030			\$	535,210		\$ 535,210	190
5339			Annual FTA Section 5339 Apportionment		i						
COAST	COAST	COAST	COAST Operating, ADA, Capital Preventive	2021-2030		_	\$	29,528,017		\$ 29,528,017	192
5307			Maintenance, Planning, FTA 5307 Funds		:				! !		
			Total			\$ -	\$	49,938,974	\$ 7,199,354	\$ 57,138,328	

RPC Region Projects in the Draft 2021-2030 Ten Year Plan

	City Town	Doods	Canno		50111			Previous	Current		Future	nflatad Cast	_
	CityTown	Roads	Scope	PE	ROW	CON		Funding	 Funding	-	Funding	nflated Cost	
29608	Epping	NH 125	NH Rte 125 Improvements from NH 101 to NH 87 - 2.6 miles	2021	2022	2025	·	1,226,830	\$ 13,057,474	\$	-	\$ 14,284,304	56
40623	Exeter	NH 111A	Bridge Replacement to address Red List Bridge carrying NH 111A over Little River (Br No 075/078)	2022	2024	2026	\$	-	\$ 3,501,310	\$	-	\$ 3,501,310	56
40436	Exeter	NH Route 111 (Kingston Road)	Widen shoulders to 5' on Kingston Road (NH Route 111) for approximately 1.1 miles. (14-26TAP)			2023	\$	158,449	\$ 1,025,102	\$	-	\$ 1,183,551	57
41717	Hampstead	NH121/Derry Rd/Depot Rd	Improve the intersection of NH121/Derry Rd/Depot Rd	2023	2026	2028	\$	-	\$ 2,569,935	\$	-	\$ 2,569,935	64
40797	Hampton	Ocean Boulevard	Improvements to Ocean Boulevard.	2021	2021	2024	\$	687,500	\$ 7,375,334	\$	-	\$ 8,062,834	64
* 41584	Hampton	NH 101/ US 1	NH 101/ US 1 Interchange Reconfiguration	2028	2028	2028	\$	-	\$ 7,408,518	\$	-	\$ 7,408,518	65
* 42573	Hampton	US 1	Address Red List bridge (163/184) carrying US 1 over PAR (ABD) in the Town of Hampton	2021	2026	2028	\$	-	\$ 7,711,913	\$	-	\$ 7,711,913	65
* 42606	Hampton	Winnacunnet Road	Complete Streets Improvements	2025	2027	2029	\$	-	\$ 1,181,661	\$	-	\$ 1,181,661	66
42115	Hampton-North Hampton- Portsmouth	I-95	Hi-Mast Light Replacement with LED Lighting at Exits 2, 3, and 4 Interchanges of I-95	2022		2022	\$	894	\$ 836,973	\$	-	\$ 837,973	67
* 42610	Kensington	NH 107/NH150	Intersection realignment and upgrades	2025	2028	2030	\$	-	\$ 2,469,461	\$	-	\$ 2,469,461	79
42517	New Castle	NH 1B	Construct Bicycle Shoulders and SW along Wentworth Rd, NH 1B from Beach Hill Rd. to Neals Pit Ln	2021	2021	2024	\$	36,000	\$ 406,489	\$	-	\$ 442,489	117
16127	New Castle-Rye	NH 1B	Bridge replace, Single Leaf Bascule Bridge, NH 1B over Little Harbor (Red List) Br No 066/071			2021	\$	5,202,505	\$ 7,124,040	\$	-	\$ 12,326,545	117
41713	New Castle-Rye	NH 1A & 1B	Bicycle and pedestrain safety accommodationson NH 1A & 1B.	2023	2025	2028	\$	-	\$ 2,926,922	\$	-	\$ 2,926,922	118
28393	Newfields- Newmarket	NH 108	Bridge Rehabilitations, address bridges carrying NH 108 over BMRR Bridge numbers 127/081 & 125/054	2021		2022	\$	561,000	\$ 5,868,852	\$	-	\$ 6,429,852	119
11238Q	Newington-Dover	NH 16 / US 4 / SPLDG TPK	Reconstruct Spaulding Tpk from LBB to Dover Toll Booth & Exit 6 interchange (incl. new soundwalls)			2021	\$	61,074,359	\$ 9,569,359	\$	-	\$ 70,643,719	119
112385	Newington-Dover	SPLDG TPK / Little Bay Bridges	Remove the superstructure General Sullivan Br & provide the most cost effective bike/ped connection	2022	2023	2024	\$	-	\$ 29,935,353	\$	-	\$ 29,935,353	120
11238U	Newington	NH 16 / US 4 / SPLDG TPK	Highway and Bridge Maintenance Facility Construction between Exit 3 and 4 along NH16			2021	\$	3,866,324	\$ 3,258,760	\$	-	\$ 7,125,084	120
11238V	Newington	NH 16 / US 4 / SPLDG TPK	Environmental Remediation at the former Newington Country Store Site	2021			\$	102,963	\$ 31,712	\$	-	\$ 134,674	121
41436	Newton	Pond Street	Address the Red List bridge carrying Pond Street over PAR in the Town of Newton (064/107)	2023		2026	\$	-	\$ 1,622,108	\$	-	\$ 1,622,108	122
29617	Newton	NH 108	Improvements to Rowe's Corner (Maple Ave, Amesbury Rd)		2021	2022	\$	330,000	\$ 973,418	\$	-	\$ 1,303,418	122
24457	North Hampton	US 1	Superstructure replacement of bridge carrying US 1 over Boston & Maine RR (Red List Br No 148/132)			2021	\$	1,347,500	\$ 5,088,600	\$	-	\$ 6,436,100	123

<u>_</u>	Project #	CityTown	Roads	Scope	PE	ROW	CON		Previous Funding		Current Funding		Future Funding	ı	nflated Cost	Page
ſ	L0044E	Plaistow-Kingston	NH 125	Reconstruct NH 125: anticipated 3 lanes, from south of	2021	2021	2023	\$	3,734,500	\$	13,466,458	\$	-	\$	17,200,958	131
-		-1		town line northerly approx 1.8 mi										_		
4	10645	Plaistow	NH 125	Signal coordination and control along corridor from	2023	2025	2026	Ş	-	\$	1,339,141	\$	-	\$	1,339,141	132
-	10011	District	NIII 424 A / NA:	Mass S/L to Old County Road	2024	2022	2025		440.000	_	4 4 2 7 6 2 4	4		_	4 227 624	400
ľ	10641	Plaistow	NH 121A / Main	Traffic Calming and Safety Improvements	2021	2023	2025	\$	110,000	۶	1,127,681	\$	-	\$	1,237,681	132
-	15724	Portsmouth, NH-	Street U.S. 1. Dymass	Bridge Replacement, US 1 Bypass over Piscataqua River		2021		٠ ,	216,170,446	۲.	5,733,156	۲.		۲	221,903,602	133
	15731	· ·	US I Bypass			2021		۶.	216,170,446	\$	5,/33,156	Ş	-	>	221,903,602	133
-	1.00	Kittery, ME Portsmouth, NH-	LOE	(Sarah Mildred Long Bridge) (Red List) Preservation of Bridge over Piscataqua River (High Level			2021	Ċ	42,724,687	ć	11 014 157	ć		Ċ	53,738,844	124
ŀ	L6189	•	1-95				2021	Þ	42,724,687	\$	11,014,157	Ş	-	>	53,/38,844	134
	L6189B	Kittery, ME Portsmouth, NH-	1.05	Bridge) ITS Improvements to I-95 from Portsmouth, NH to York,			2021	ċ	1,267,143	Ļ	4,651,389	\$		\$	5,918,532	134
		York, ME		ME									-			
	29640	Portsmouth	US 1	US Rte 1 Improvements (1.7 mi.) from Constitution Dr	2022	2022	2025	\$	1,265,000	\$	10,337,654	\$	-	\$	11,602,654	135
				to Wilson Rd & from Ocean Rd to White Cedar Dr												
4	10644	Portsmouth	Market Street - RR	Railroad crossing upgrade on Market Street	2023	2025	2026	\$	-	\$	887,436	\$	-	\$	887,436	136
7	10642	Portsmouth	Maplewood	Complete Streets improvements on Maplewood	2021	2023	2025	\$	50,000	\$	692,904	\$	-	\$	742,904	136
			Avenue	Avenue from Congress Street to Vaughan Street				ļ [*]	,	ļ [*]	,			·	,	
**	12611	Portsmouth	Grafton Drive	Intersection Improvements on Grafton Drive by	2026	2028	2029	\$	-	\$	1,394,639	\$	-	\$	1,394,639	137
				Portsmouth Transportation Center and Pease Golf												
				Course				İ								
**	12608	Portsmouth	Market St/Russell	Intersection Improvements	2026	2028	2029	\$	-	\$	1,394,639	\$	-	\$	1,394,639	137
			St					į								
**	12612	Portsmouth	International Drive	Signalization of International Drive/ Manchester	2027		2030	\$	-	\$	387,555	\$	-	\$	387,555	138
				Square/ Corporate Drive Intersection				<u> </u>								
	L0418X	Salem-	I-93	Final Design (PE) and ROW for I-93 Salem to	2021			\$	8,766,955	\$	163,966	\$	-	\$	8,930,921	142
		Manchester		Manchester Corridor post September 4, 2014				<u> </u>								
	L2334	Salem	NH 28	Reconstruct Depot Intersection NH 28 Broadway and			2021	\$	10,691,530	\$	1,542,000	\$	-	\$	12,233,530	147
				NH 97 Main Street add turn lanes on NH 28 MUPCA												
-	11412	Sandown	Phillips Road	Bridge Replacement - Phillips Road over Exeter River -	2027	2027	2027	\$	-	\$	700,317	\$	-	\$	700,317	148
				BR. #093/109												
4	1712	Seabrook	US-1	Capacity Improvements on US 1 between New Zealand		2021	2023	\$	300,000	\$	2,668,081	\$	-	\$	2,968,081	149
				Road and the Hampton Falls Town Line.												
**	12609	Seabrook	Seabrook Branch	Multi-use Path on Former B&M Railroad Tracks	2027		2030	\$	-	\$	1,386,773	\$	-	\$	1,386,773	150
			Rail Corridor		į			<u> </u>		<u> </u>						
	L5904	Seabrook-	NH 1A	Reconstruction of the Red List bridge carrying NH 1A	2021	2021	2023	\$	3,148,028	\$	40,536,207	\$	-	\$	43,684,235	149
		Hampton		over Hampton River (Br No 235/025)												
4	1711	Stratham	NH108/Bunker Hill	Signalization, Turn Lanes and Intersection Realignment	2023	2025	2028	\$	-	\$	1,283,059	\$	-	\$	1,283,059	161
			Avenue	at the NH108/ Bunker Hill Intersection.	İ			į								
L								<u> </u>								
				Total					262 022 612						E77 A72 22E	

Total \$ 362,822,613 \$ 214,650,506 \$ - \$ 577,473,225

Project	# CityTown	Roads	Scope	PE ROW	CON	Previous Funding		Current Funding		nflated Cost	Page
** 14800A	Salem to	I-93	Mainline, Exit 1-STA 1130 & NH38 (Salem), Bridges	2021-2025		\$ 16,044,630	\$	33,727,395	\$ -	\$ 49,772,025	144
	Manchester		073/063 & 077/063 Both Red List-Debt Service								
42710	Seabrook-	NH 1A	Debt Service Project for Seabrook-Hampton 15904	2023-2030-	+	\$ -	\$	11,604,036	\$ 7,199,354	\$ 18,803,390	150
	Hampton				į		į				
CART	CART	CART	CART Operating, ADA, Capital Preventive Maintenance,	2021-2030			\$	6,621,433		\$ 6,621,433	189
5307			Planning, FTA 5307 Funds		İ						
CART	CART	CART	CART funding for Seniors and Individuals with	2021-2030			\$	1,650,278		\$ 1,650,278	189
5310			Disabilities. Annual FTA Section 5310 Apportionmennt		į		ļ				
CART	CART	CART	CART funding for Capital Vehicles and Equipment.	2021-2030			\$	535,210		\$ 535,210	190
5339			Annual FTA Section 5339 Apportionment		i						
COAST	COAST	COAST	COAST Operating, ADA, Capital Preventive	2021-2030		_	\$	29,528,017		\$ 29,528,017	192
5307			Maintenance, Planning, FTA 5307 Funds		:				! !		
			Total			\$ -	\$	49,938,974	\$ 7,199,354	\$ 57,138,328	





156 Water Street | Exeter, NH 03833 603-778-0885 | www.theRPC.org

MEMORANDUM

To: MPO Policy Committee

From: Scott Bogle, Senior Transportation Planner

Date: October 4, 2019

RE: Congestion Mitigation/Air Quality (CMAQ) Proposal Evaluation

September 6th was the deadline for submitting proposals in the current funding round of the Congestion Mitigation/Air Quality (CMAQ) Program. While we received 12 letters of interest back in June from communities or agencies considering projects, only four full proposals were ultimately received from the RPC region. In aggregate these proposals request \$2,360,000 in federal funding and have a total project cost of \$2,950,000.

In addition, three projects were received from agencies outside the RPC region for projects which will benefit the region. These request an additional \$2,577,000 in federal funding. Statewide 21 full proposals were submitted requesting \$14,507,899 in federal funding. This compares to the approximately \$13.5 million pool available statewide for the two-year funding round.

Staff are in the process of developing analyses of the potential air quality benefits for the four projects originating in our region. These will be used to calculate an air quality improvement cost/benefit factor used in statewide project prioritization.

Staff are holding off in developing draft regional rankings for projects based on communication from NHDOT this week noting the possibility that NHDOT would fund all projects put forward that are ultimately determined eligible for CMAQ funding. The email indicated that one or more projects submitted may be determined ineligible by the Federal Highway Administration, and the removal of 1-2 projects would allow all remaining projects to be funded. Even if all projects are determined eligible, the total dollar value requested is only approximately 7% over the amount of funding NHDOT has indicated is available, and the Department's recent practice has been to approve a small number of additional projects to hold in reserve in case other projects do not move forward in a timely manner.

If the usual regional and statewide ranking process does turn out to be necessary, staff will bring project summary sheets and draft rankings to the meeting on Wednesday. In the meantime if you have questions please contact me at 603-658-0515 or sbogle@therpc.org.

Congestion Mitigation/Air Quality Program 2019 Application Round Full Proposals submitted from RPC Region Communities

#	Applicant	Description	Estimated roject Cost	deral CMAQ Funds Requested	Lo	ocal Match	Federal CMAQ Share
19-05CMAQ	Pease Development Authority	<u>Electric Vehicle Charging Stations</u> - Install EV charging stations at two Pease TradePort locations including the Portsmouth International Airport passenger terminal and Pease Golf Course.	\$ 50,000	\$ 40,000	\$	10,000	80%
19-04CMAQ	Pease Development Authority	<u>Turning Lane at Pease Blvd/Arboretum Dr/New Hampshire Ave</u> - Construct a northbound right turn lane on New Hampshire Avenue. Intersection was upgraded to a 4-way stop in 2016.	\$ 400,000	\$ 320,000	\$	80,000	80%
19-12CMAQ	Town of Salem	<u>Traffic Signal Optimization on NH28</u> - Update Salem's Advanced Traffic Management System (ATMS) to include adaptive signal control technology and extend current signal coordination system on NH28 northward from Main Street to the Windham town line.	\$ 1,500,000	\$ 1,200,000	\$	300,000	80%
19-13CMAQ	Town of Salem	<u>Salem Bike-Poed Corridor Phases IV & V</u> - Construct approximately one mile of multi-use trail on the Manchester and Lawrence rail corridor from Main Street to Rockingham Park Blvd. Part of the Granite State Rail Trail.	\$ 1,000,000	\$ 800,000	\$	200,000	80%
	rojects in RPC Reg Is from Outside A	ion Agencies that Serve the RPC Region	\$ 2,950,000	\$ 2,360,000	\$	590,000	80%
19-03CMAQ	UNH Wildcat Transit	Fleet Replacement - Purchase 2 new CNG Buses and one Diesel (B20 biodiesel) bus to replace 2006 Eldorado EZ-Rider II diesel 35' buses. Buses cost ~\$541,200/unit	\$ 2,164,800	\$ 1,200,000	\$	964,800	55%
19-14CMAQ	NNEPRA	<u>Dover Siding Track Rehabilitation</u> - Rehabilitate 2-mile long siding in Dover and Rollinsford, enabling speed increase from 10mph to 30 mph, reducing train delays and improving safety.	\$ 1,071,250	\$ 857,000	\$	214,250	80%
19-21CMAQ	NHDOT Traffic Bureau	Statewide Traffic Signal Optimization - Evaluate operational paraters to determin upgrades includig flashing yellow arrows and optimized signal timing at approximately 10 locations statewide.	\$ 625,000	\$ 500,000	\$	125,000	80%
Subtotal for P	roject Outside but	Serving RPC Region	\$ 3,861,050	\$ 2,557,000	\$	1,304,050	66%
GRAND TOTA	L FOR RPC REGION		\$ 6,811,050	\$ 4,917,000	\$	1,894,050	72%

STATEWIDE TOTAL = 21 projects from 18 applicants requesting \$14,507,899 in Federal funding

2019 CMAQ summary

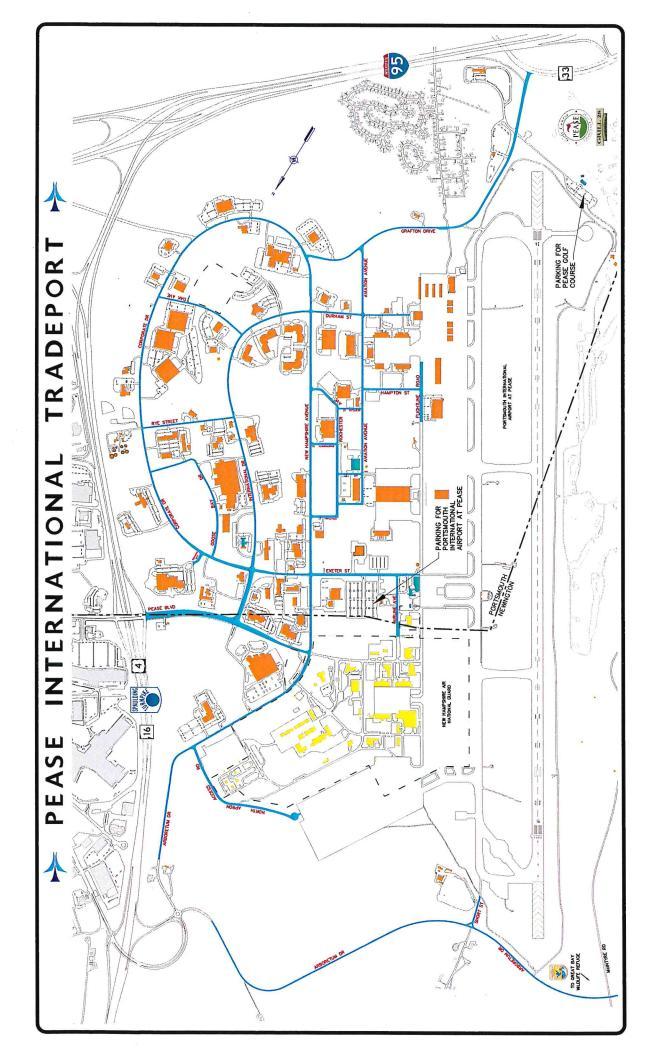
RPC	Town	ApplicationID	sponsor	Description	Fed \$ Infrastructure	Fed\$ Transit
Central NH	RPC and NCC					
	Concord	19-20CMAQ	New Hampshire Department of Environmental Services	Purchase and install electronic vehicle charging stations at three locations. Concor at Hazen Drive: 3 dual nozzle Level 2 EVSE, and S. Fruit Street: 3 dual nozzle Level 2 EVSE. Franconia Notch (either at Cannon Mountain or the Flume): 3 dual nozzle Level 2 EVSE	\$163,240.00	
Lakes RPC						
	Belmont	19-17CMAQ	Town of Belmont	Intersection improvements at the intersection of NH140 and Main Street.	\$466,148.00	
Nashua RPC						
	Milford	19-19CMAQ	Town of Milford	Construct signals and intersection improvements a the Nashua Street / Pone Hill Intersection	\$642,080.00	
	Milford	19-18CMAQ	Town of Milford	Construct a 5' sidewalk and bicycle lane for approximately 1,900 LF from the intersection of West St / Osgood Road to the intersection of Osgood Rd and Mason Rd and from the intersection of Osgood Rd/Armory Road to the Granite Town Rail Trail.	\$610,400.00	
	Nashua	19-16CMAQ	City of Nashua	Intersection and roadway improvements a the Canal Street/Franklin Street /Main Street intersection in the Railroad Square area.	\$1,199,998.00	
NCC, Centra	al NH RPC, Lakes RPC, Strat	tham RPC, Southern	RPC, Rockingham RPC, Sou	thwest RPC, Nashua RPC,		
	Statewide	19-21CMAQ	NHDOT Bureau of Traffic	Evaluate operational parameter to determine upgrades includeing flashing yellow arrows and optimized signal timing at approximately 10 locations statewide.	\$500,000.00	
North Coun	try Council					
	Littleton	19-01CMAQ	Littleton	Construct Park-n-Ride Lot, Construct Rail-Trail, and Purchase 2 Ford Transit vans	\$851,033.00	\$72,000.
Rockingham	n RPC					
	Portsmouth-PDA	19-04CMAQ	Pease Development Authority	Construct right turn lane on the northbound direction of New Hampshire Ave at the Pease Boulevard/Arboretum Drive/New Hampshire Avenue intersection	\$320,000.00	
	Portsmouth-PDA	19-05CMAQ	Pease Development Authority	Purchase and install four electric charging stations for electric vehicles a the Portsmouth International Airport and the Pease Golf Course	\$40,000.00	
	Salem	19-12CMAQ	Town of Salem	Imporve signal operation at 28 intersections doing a complete Systems Engineering process to identify hardware and software upgrades needed.	\$1,200,000.00	
	Salem	19-13CMAQ	Town of Salem	Construct rail trail along NH 28 for approximately 1 mile, from Main Street to Central Street connecting to Rockingham Park Boulevard.	\$800,000.00	

Wednesday, September 11, 2019

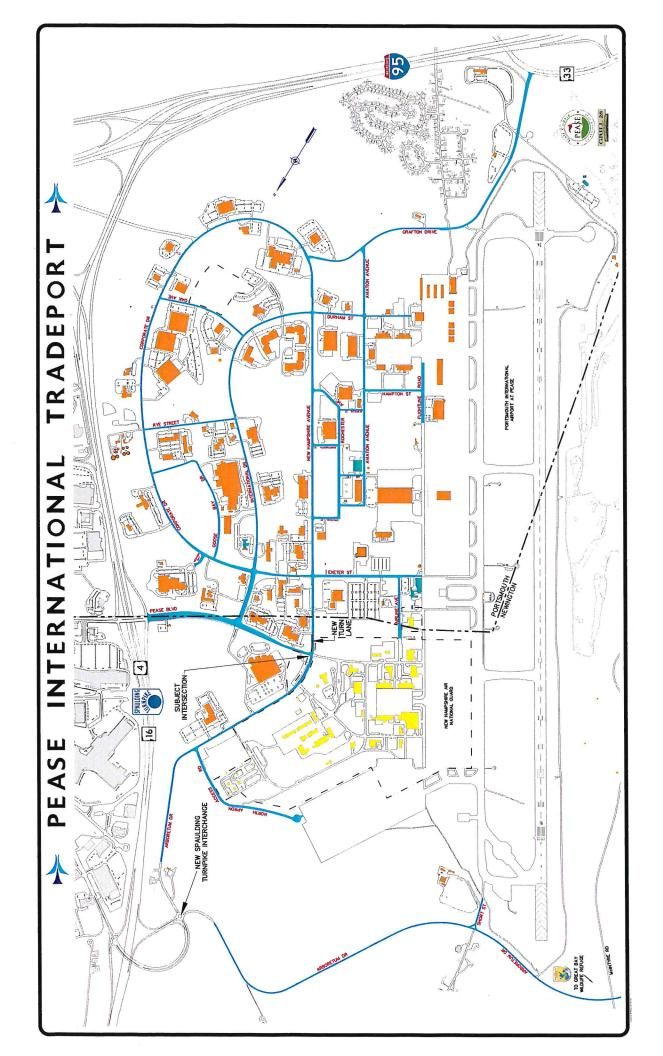
RPC	Town	ApplicationID	sponsor	Description	Fed \$ Infrastructure	Fed\$ Transit
Southern RPC	Manchester	19-10CMAQ	The Derryfield School	Construct a roundabout at the entrance to the Derryfield School at the River Road / Bicentennial	\$1,200,000.00	
				Road intersection		
	Manchester	19-15CMAQ	City of Manchester Department of Public Works	Construct a northbound right turn lane and modify lane utilization at the S Willow Street (State Route 28) and Weston Road intersection.	\$800,000.00	
Southwest RPC						
	Hinsdale	19-06CMAQ	Town of Hinsdale	School Street improvements to reduce congestion and vehicle idling and to allow better pedestrian movement	\$796,800.00	
	Nelson	19-09CMAQ	Town of Nelson	Purchace an AWD EV pickup truck to be used as a police cruiser and purchase and install infrasture needed to provide renewable energy for its operation	\$18,000.00	\$75,000.00
Strafford RPC						
	Dover	19-14CMAQ	Northern New England Passenger Rail Authority	Track rehabilitation - Replacement of existing jointed rail with new 115 lb CWR between CPF 242 & CPF 243, replacement of worn turnouts and/or switch components within seven switches including replacement of switch timbers, selective tie replacement, tie plates, spikes and rail anchors.	\$857,000.00	
	Durham-UNH	19-03CMAQ	University of New Hampshire - Wildcat Transit	Purcahse 2 CNG Buses and one Diesel (B20 biodiesel) bus		\$1,200,000.00
	Lee	19-02CMAQ	NH DOT	Construct up to an 80 space Park-n-ride Lot near the junction of US4 and NH125	\$975,000.00	
	Rochester	19-08CMAQ	City of Rochester	Construct left turn lane on Columbus Avenu (NH125) at Summer Street.	\$688,000.00	
Upper Valley La	ake Sunapee RPC					
	Lebanon-Advanced Transit	19-07CMAQ	Advance Transit, Inc.	Operating assistance to augment public transit service on Advance Transit's Red Route		\$403,200.00
	New London	19-11CMAQ	NH Department of Transportation, Bureau of Rail and Transit	Expand the New London Park-n-Ride lot creating approximately 50 additional parking spaces	\$630,000.00	
				Sub-Total	\$12,757,699.00	\$1,750,200.00
				Total Fed\$ Re	quested \$14	1,507,899.00

Wednesday, September 11, 2019 Page 2 of 2

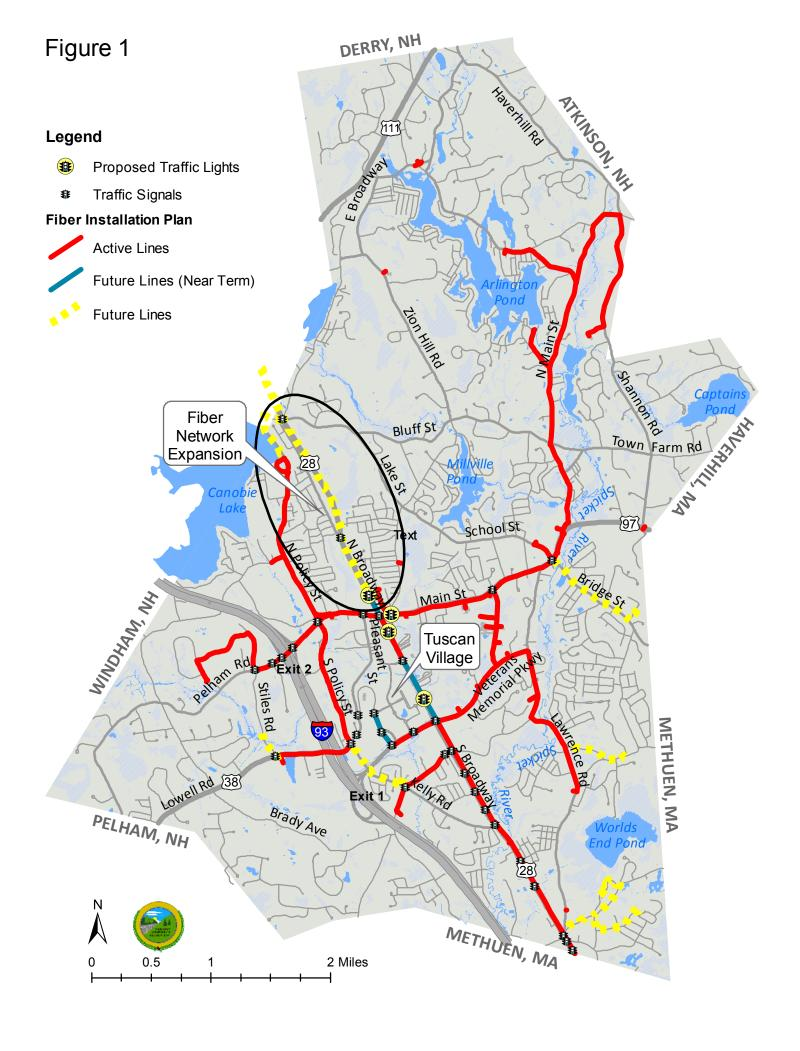
Rockingham M	IPO 2019	CMAQ	Project Summary and Evaluation Sh	neet
Evalu (See Crite	iation eria Shee	t)	Project Location: Portsmouth	Project ID: 19-05CMAQ
Criterion	Staff Score	Your Score	Project Title: Electric Vehicle Charg	ring Stations
Project Readiness: Support Letter (10 pts)	10	0	Applicant: Pease Development Auth Brief Project Description: Install electric vehicle (EV) charging	•
Project Readiness: LPA Certified Staff (5 pts)	5	0	electric vehicles and encourage pros	or charging stations will be installed l serve customers who currently own pective owners by demonstrating the
Project Readiness: Plan Listing (5 pts)	3	0	availability of charging infrastructur	e.
Financial Readiness: Funds Ready (15 pts)	15	0		
Financial Readiness: Funds w/in 6 Mos. (10 pts)	0	0		
Financial Readiness: Audit (5 pts)	5	0	Total Funding Request: \$50,000 Source of Match: PDA funds already	y approved by PDA Board
Stewardship & Sustainability (25 pts)	25	0	Federal Share: \$40,000 (80%) Non-Federal Share: \$10,000 (20%) Air Quality Impacts: XX kg/day NO	ox and XX kg/day VOC in 2021
Air Quality Benefits (35 pts)	TBD	0	Public Input, Plan Support & Other	
Regional Priority (10 pts)	TBD	0	Not listed in any local or regional place calls for expanded deployment of ele	ans. The NH Climate Action Plan ectric vehicle charging infrastructure.
Cost/Benefit Ra \$XX/ kg VOC r \$XX/ kg NOx re	eduction			
Staff ranking ba	sed on cr	iteria		



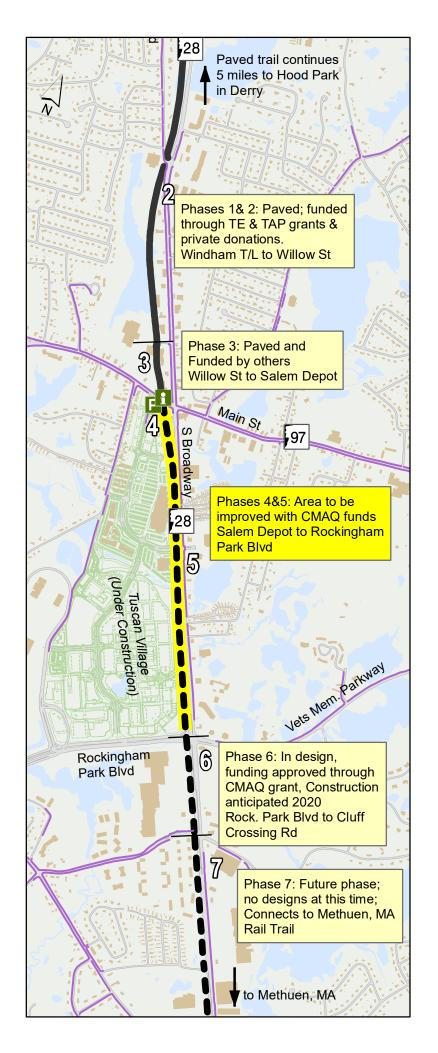
Rockingham M	IPO 2019	CMAQ	Project Summary and Evaluation Sh	neet
Evalı (See Crite	iation eria Shee	t)	Project Location: Newington	Project ID: 19-04CMAQ
Criterion	Staff Score	Your Score	Project Title: Turning Lane at Pease Avenue	Blvd/Arboretum/New Hampshire
Project Readiness: Support Letter (10 pts)	10	0	Applicant: Pease Development Auth Brief Project Description: Construct a northbound right turn later	nority (PDA) ne on New Hampshire Avenue at the
Project Readiness: LPA Certified Staff (5 pts)	5	0	a 4-way stop control and right turn l	VHB in 2016 as meeting warrants for
Project Readiness: Plan Listing (5 pts)	5	0	wait time for vehicles proceeding in	o was implemented in 2016. The ion by reducing the queue length and all directions, thus reducing
Financial Readiness: Funds Ready (15 pts)	15	0	maintenance of roads on Pease Trad	ment with the City of Portsmouth for eport, such that the City of
Financial Readiness: Funds w/in 6 Mos. (10 pts)	0	0	Portsmouth will be responsible for n including snow removal.	naintenance of the new lane,
Financial Readiness: Audit (5 pts)	5	0	Total Funding Request: \$400,000 Source of Match: PDA funds already	y approved by PDA Board
Stewardship & Sustainability (25 pts)	25	0	Federal Share: \$320,000 (80%) Non-Federal Share: \$80,000 (20%) Air Quality Impacts: XX kg/day NO	ox and XX kg/day VOC in 2021
Air Quality Benefits (35 pts)	TBD	0	Public Input, Plan Support & Other	
Regional Priority (10 pts)	TBD	0	Project is identified in the PDA Cap MPO Long Range Plan. Project scor regional Ten Year Plan priorities, bu	red well in evaluation of projects for
Cost/Benefit Ra \$XX/ kg VOC r \$XX/ kg NOx re	eduction		based on immediate need.	
Staff ranking ba	sed on cr	iteria		



Rockingham M	IPO 2019	CMAQ	Project Summary and Evaluation S	Sheet
Evalı (See Crite	iation eria Shee	t)	Project Location: Salem	Project ID: 19-12CMAQ
Criterion	Staff Score	Your Score	Project Title: Route 28 Traffic Sign	nal Optimization
Project Readiness: Support Letter (10 pts)	10	0		to an Adaptive Traffic Signal Control
Project Readiness: LPA Certified Staff (5 pts)	5	0	response to current traffic condition will extend Salem's current signal northward from Main Street to the	
Project Readiness: Plan Listing (5 pts)	5	0	needed at each of the 28 signalized	
Financial Readiness: Funds Ready (15 pts)	15	0	replacement of loop detection syste	ment of controllers and/or cabinets, ems with video detection, installing e along the corridor, and implementing able full ATSC functionality.
Financial Readiness: Funds w/in 6 Mos. (10 pts)	0	0	_ I	ased traffic volume and turning uscan Village Development, reducing idle time and associated emissions.
Financial Readiness: Audit (5 pts)	5	0	Total Funding Request: \$1,500,000 Source of Match: Town of Salem to	
Stewardship & Sustainability (25 pts)	25	0	Federal Share: \$1,200,000 (80%) Non-Federal Share: \$300,000 (20%) Air Quality Impacts: XX kg/day N	,
Air Quality Benefits (35 pts)	TBD	0		Capital Improvement Plan and 2016
Regional Priority (10 pts)	TBD	0		stem is included in the I-93 Traffic 88 serves as an emergency alternate
Cost/Benefit Ra \$XX/ kg VOC r \$XX/ kg NOx re	eduction			
Staff ranking ba	sed on cr	iteria		



Rockingham MPO 2019 CMAQ Project Summary and Evaluation Sheet					
Evaluation (See Criteria Sheet)			Project Location: Salem	Project ID: 19-13CMAQ	
Criterion	Staff Score	Your Score	Project Title: Salem Bike-Ped Corridor Phases IV & V		
Project Readiness: Support Letter (10 pts)	10	0	Applicant: Town of Salem Brief Project Description: Construct approximately one mile of multi-use trail on the Manchester and Lawrence rail corridor from Main Street to Rockingham Park Blvd. Phase IV will run along Route 28 from Main Street to Central Street, and Phase V will connect to Rockingham Park Blvd. Part of the Southern NH Rail Trail and Granite State Rail Trail, which will run from the		
Project Readiness: LPA Certified Staff (5 pts)	5	0			
Project Readiness: Plan Listing (5 pts)	5	0	Massachusetts border in Salem to the Vermont border in Lebanon. The trail corridor parallels NH Route 28, a high volume arterial with little to no accommodation for bicycling or walking. As such the trail serves as a critical non-motorized access corridor connecting multiple commercial and residential areas. The segments proposed for construction here run along the eastern edge of the 170-acre mixed-use Tuscan Village development. When complete the development will include over 700 residential units, a hotel, retails shops and restaurants, entertainment venues and a medical facility. Maintenance will be handled as a partnership between the Town and the local volunteer group Friends of the Salem Bike-Ped Corridor (FSBPC). Total Funding Request: \$1,000,000 Source of Match: Tuscan Village Developers (Public-Private Partnership)		
Financial Readiness: Funds Ready (15 pts)	15	0			
Financial Readiness: Funds w/in 6 Mos. (10 pts)	0	0			
Financial Readiness: Audit (5 pts)	5	0			
Stewardship & Sustainability (25 pts)	25	0	Federal Share: \$800,000 (80%) Non-Federal Share: \$200,000 (20%) Air Quality Impacts: XX kg/day NOx and XX kg/day VOC in 2021 Public Input, Plan Support & Other Notes: Identified in Town 2016 Master Plan, Route 28 Bike/Ped Corridor Study		
Air Quality Benefits (35 pts)	TBD	0			
Regional Priority (10 pts)	TBD	0	(2012), Salem-Concord Bikeway Feasibility Study (2003), RPC MPO Long Range Transportation Plan (2017).		
Cost/Benefit Ratio \$XX/ kg VOC reduction \$XX/ kg NOx reduction					
Staff ranking based on criteria					



Salem Bike-Ped Corridor Phasing Plan



Paved Trail Sections



Unpaved Trail Sections



Information Kiosk / Rest Room Facilities



Parking/Access




Roads

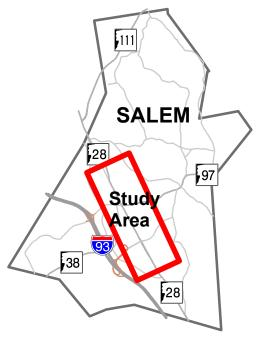


Public Sidewalks



Buildings





2,000 Feet