



May 3, 2021

Tom Jameson
TAP Program Manager
NHDOT Bureau of Planning & Community Assistance
7 Hazen Drive - PO Box 483
Concord, NH 03302

Dear Tom,

On behalf of the Rockingham Planning Commission (RPC), I am forwarding for consideration by the State Transportation Alternatives Program (TAP) Advisory Committee the regional project evaluations and rankings for the applications for federal TAP funding received in the RPC region. The RPC received two applications requesting a total of \$1,260,000 in federal funding. Attached please find the following documents:

- 1) A summary table with information on project applicant, project description, total project cost, requested federal funds and final MPO Policy Committee rankings.
- 2) Individual summary sheets for each of the two project applications received in the region, prepared by staff and used by MPO Technical Advisory Committee and MPO Policy Committee members in their reviews and rankings of the projects. Members of both committees also had access to the full project proposals.

Our agency, fulfilling its role in the TAP process defined by the NHDOT, solicited project proposals, provided technical assistance to applicants as requested, and has screened and evaluated all applications. The project proposals were evaluated using the statewide criteria used in the prior TAP funding round. Proposals were evaluated and ranked by the MPO Technical Advisory Committee (TAC) at their meeting on March 25, 2021. The MPO Policy Committee reviewed projects and adopted final regional rankings at their meeting on April 14, 2021. The prioritized list of projects for the RPC regions includes:

- 1) Rye Town Center Complete Streets (Ranked #1 by MPO) (\$925,000 total with a \$740,000 proposed TAP share)
- 2) <u>Salem Cluff Road/Braemoor Woods Connector Sidewalk (Ranked #2 by MPO)</u> (\$650,000 total with a \$520,000 proposed TAP share)

The project from Rye was identified by both the TAC and Policy Committee as the top ranked project for the region. This said the MPO fully endorses both projects for funding at the State level. Should you need further information regarding the review and ranking process used by our agency, or further information on individual projects, feel free to contact me or Scott Bogle at troache@therpc.org or sbogle@therpc.org, or 778-0885.

Sincerely,

Tim Roache, Executive Director Rockingham Planning Commission

CC: Richard McDermott, RPC Chairman

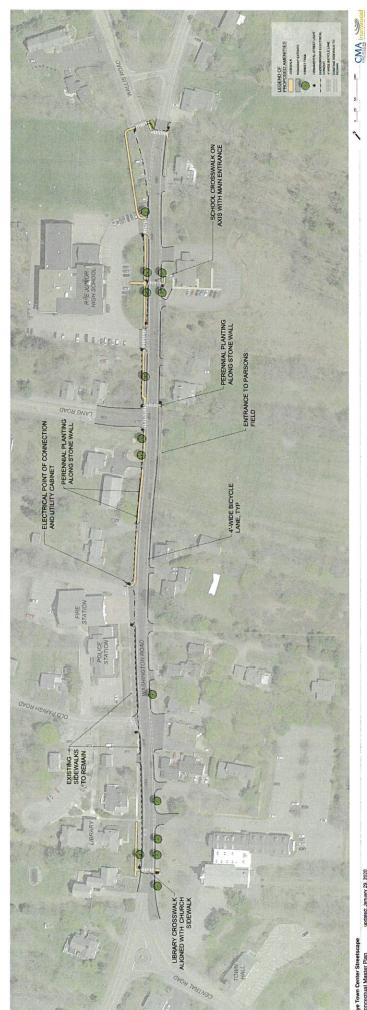
Transportation Alternatives Program 2021 Funding Round

Full Proposals Received from RPC Region Communities

#	Municipality	Description		Estimated Project Cost		ederal TAP Funds Requested	Match Percent	MPO Ranking
RPC-TA21-2	Rye	Town Center Complete Streets - Construct sidewalk, shoulder bicycle lane and new crosswalks on Washington Road from Central Road to Wallis Road in Rye town. Connects Rye Junior High to Public Library, Town Hall, Parsons Field, and church used by Rye Recreation Dept for youth and senior programs. Project developed out of PlanNH Charrette. Identified in Rye SRTS Travel Plan (2007) and Rye Shoulder Study (2020).	\$	925,000	\$	740,000	20%	1
RPC-TA21-1	Salem	Cluff Road Sidewalk/Path Connection - Improve connections from Salem Bike/Ped Corridor (rail trail) to adjacent neighborhoods. Proposes sidewalk and/or path connecting Braemoor Woods neighborhood off of Cluff Road approx. 1300' to existing sidewalk on Cluff Road, rail trail and retail on South Broadway/NH28.	\$	650,000	\$	520,000	20%	2
Totals			\$	1,575,000	\$	1,260,000		

2021 Transpor			s Program Project Summary and	d Evaluation Sheet			
Evaluation			Project Location: Rye	Project ID: RPC-TA21-2			
(See Criteria Sheet)							
Criterion Staff Score			Project Title: Town Center Complete Streets				
1. (13pts)			Applicant: Town of Rye				
Project	13						
Support			Brief Project Description:				
2. (17pts)			The Terror of Deer in the second of				
Financial	15			redesign and reconfigure approximately 1,900 ne main roadway through town and a Class IV			
Readiness				l add shoulder expansions, bike lanes and new			
3. (7 pts)				Il include installing a setback sidewalk on the			
Feasibility	7			connecting the Grange Monument and Rye			
				f the project to the Rye Public Library at the			
4. (13 pts)	10			reating bicycle lanes on Washington Road			
Stress	10			educing vehicle travel lanes to 10 feet. The fer between the sidewalk and bike lane and the			
Analysis			addition of necessary and historica				
LTS LTS Now After							
Now Alter				afe routes to schools, to playing fields and the			
7 (14)				hrough 8; it will allow residents and visitors			
5. (14 pts)				ly in the center of town; and it will connect s such as the library, the church used for rec			
Improve Safety	14		department programming, and His	•			
Conditions			1 - F				
6. (18 pts)				s reviewed plan and concluded it will not			
Project	18		adversely affect historic resources	in the town center.			
Connectivity	10						
7. (12 pts)			Total Project Cost: \$925,000 [\$740	0.000 Federall			
Socio-Econ	8		Source of Match: \$300,000 (Warr				
Benefits							
8. (6 pts)]	Federal Percentage: 80%				
RPC/MPO	6		Non-Federal Percentage: 20%				
Rank				OOT will manage project for town for a fee if			
			selected.				
T-4-1	91		Other Comments:				
Total	1			P (2021), Rye Master Plan (2018), Rye Safe			
				(2008), PlanNH Charrette (2018).			
TAC				nning Board, Conservation Comm, Heritage			
	1 1			m, Police & Fire Depts, Rye Junior High			
Ranking	1		School, SAU50, SABR. • Connects Rye Junior High (gr	rades 5-8), Rye Public Library, Town Hall,			
				arsons Field recreation area and connecting			
			trails and adjacent residential				
			_				
MDO							
MPO	1						
Ranking							

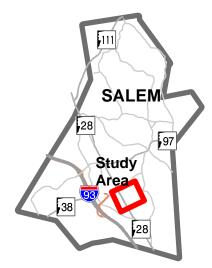
Rockingham Planning Commission

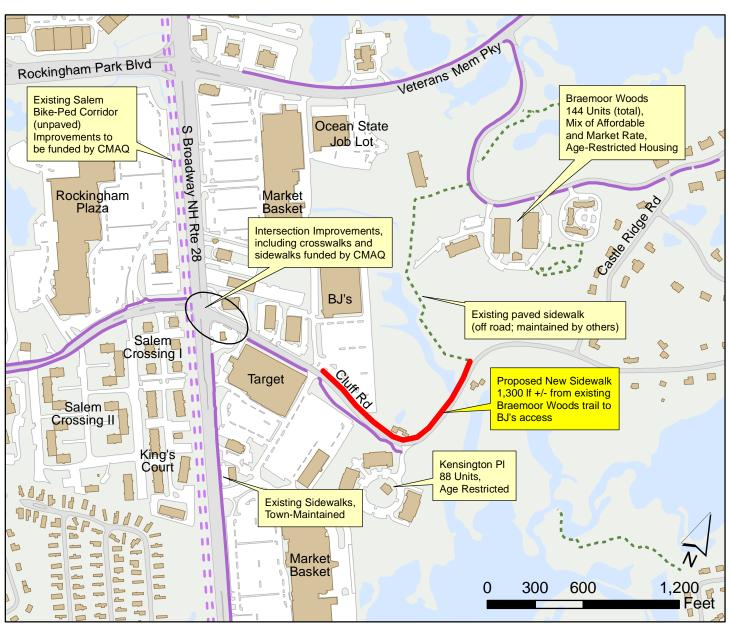


Rye Town Center Streetscape Conceptual Master Plan

Rockingham Pla			Program Project Summary and	Evaluation Sheet				
Evaluation (See Criteria Sheet)			Project Location: Salem	Project ID: RPC-TA21-1				
Criterion Staff Score			Project Title: Cluff Road/Braemoor Woods Connector Path					
1. (13pts) Project Support	11		Applicant: Town of Salem Brief Project Description:					
2. (17pts) Financial Readiness	12		The goal of this project is to close a key gap in sidewalk on Cluff Road in Salem, NH, allowing for safe pedestrian access between the Braemoor Woods neighborhood and the Route 28 commercial strip, including the Salem Bike-Ped Corridor. A paved path constructed as part of the Braemoor Woods development					
3. (7 pts) Feasibility 7			is open to the public and provides a pleasant walking route through a wooded area. The path does not currently provide any transportation value, as it terminates at Cluff Road with no pedestrian facilities. Where the path meets					
4. (13 pts) Safety - Stress Analysis LTS LTS Now After	13		Cluff Road, there is little to no road shoulder, and curves severely restrict sight distances for motorists. The Cluff Road sidewalk terminates just 700 feet away on the south side of Cluff Road, but it would be nearly impossible for a pedestrian to safely reach it from the Braemoor Woods path. Salem proposes constructing a 5-foot wide paved sidewalk with 6-inch granite					
5. (14 pts) Improve Safety Conditions	12		curbing along the north side of Cluff Road from the location where the Braemoor Woods path meets Cluff Road to the BJ's driveway, a distance of about 1,300 feet. While other options are possible, we feel that the BJ's driveway would provide the safest location for the crosswalk. This crosswalk will connect pedestrians to the existing sidewalk on the south side of Cluff Road, likely with the use of a pedestrian hybrid beacon (Attachment B).					
6. (18 pts) Project Connectivity	18		Roll, likely with the use of a pedes	orian nyona seacon (reachment B).				
7. (12 pts) Socio-Econ Benefits	12		Total Project Cost: \$650,000 [\$520] Source of Match: \$130,000 (Selectron)	,000 Federal] men commit to 2022 warrant article)				
8. (6 pts) RPC/MPO Rank	4		Federal Percentage: 80% Non-Federal Percentage: 20% Municipally Managed? Yes					
Total	89		1 0	1 Sidewalk Plan and 2016 Sidewalk				
TAC Ranking	2		 Committee Report, both of which are referenced in the 2016 Master Plan. Listed in the RPC MPO LRTP (2021) Connects Braemoor Woods neighborhood, including senior and general low/mod-income apartments, to destinations throughout town via the Salem Ped/Bike Corridor spine route and Cluff Road. No known cultural, archaeological, or hazardous materials have been identified within the project limits. 					
MPO Ranking	2		 Letters of support from Select Board, Sidewalk Committee, Friends of Salem Bike-Ped Corridor. Funds will be gross appropriated at the 2022 Salem Town Meeting, while impact fees will likely be used to fund the local match portion. Sidewalk leaves no room for shoulder bicycle route. 					

Attachment A





Proposed Cluff Road Sidewalk Improvements, Salem, NH Panel 1 of 2 100 150 200 12266 740 BJ's Sidewalk Considerations: Posible wetla 739 - Resurface road after sidewalk install impact consider - Poor sight distance @ Kensington Place - Existing vehicle speeds - Advance warning signs New 5.5' si - Provide connection to Target, BJ's and Rail Trail for Braemoor Woods area residents w/granite Provide safe crossing location with adequate sight distance 11473 New overhead ADA compliant ramps pedestrian crossing **Limits of CMAQ** @ driveway crossings signal Project #41750) Cluff Rd New 5.5' Sidewalk w/granite curb Existing 5' Sidewalk 718 Resurface road after sidewalk install Legend **Target** New Ped. Crosswalks Existing 5' Sidewalk Proposed New Sidewalks Kensington **Place** New Ped. Crosswalk (CMAQ) New Sidewalk (CMAQ) Existing Sidewalks (Town Maintained) Existing Sidewalk (non-Town

Maintained)

Salem Parcels

